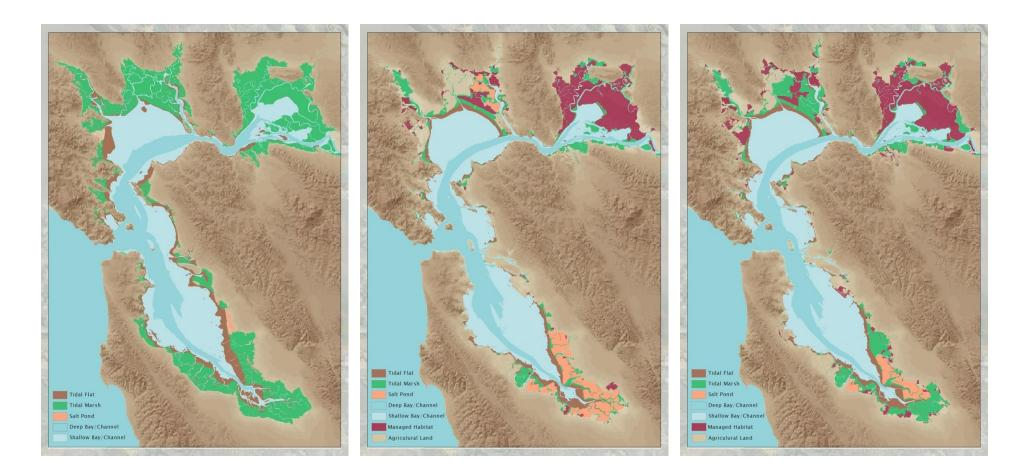


#### SAN FRANCISCO BAY RESTORATION AUTHORITY

The Restoration Authority & Measure AA: Funding the Restoration of San Francisco Bay

> Jessica Davenport, Deputy Program Manager Presentation to Berkeley City Council December 7, 2021

#### Wetland Loss and Restoration




~1850

~2000



#### Goal of 100,000 Acres of Healthy Tidal Marshes



#### **22,000 acres** Additional acquisition/ restoration to reach goal

**25,000 acres** Protected/planned for marsh restoration

**13,000 acres** Wetlands restored to tides since 2000

**40,000 acres** Healthy tidal marsh as of 2000

#### Why Restore Bay Habitats?

- Home for hundreds of fish and wildlife species
- Filter for pollutants
- Outdoor recreational opportunities
- Flood protection by reducing wave energy



SAN FRANCISCO BAY RESTORATION AUTHORITY

#### **Wetland Restoration Challenges**

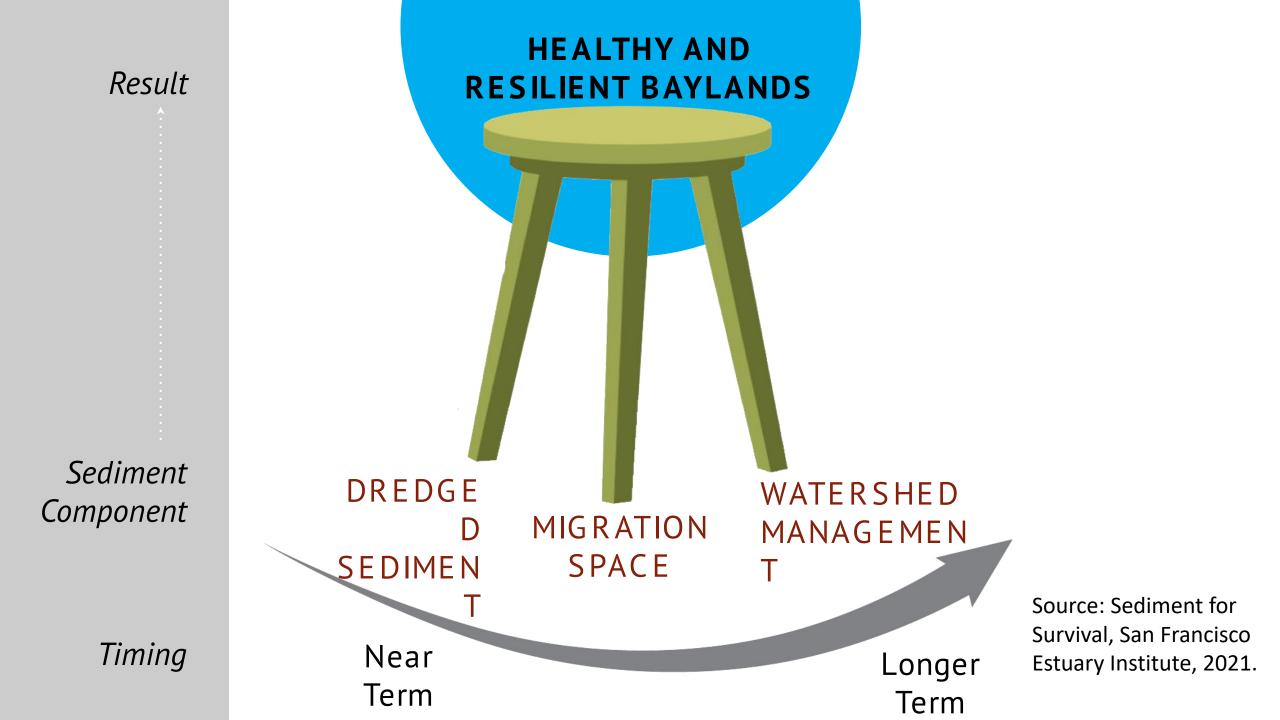
#### • Money

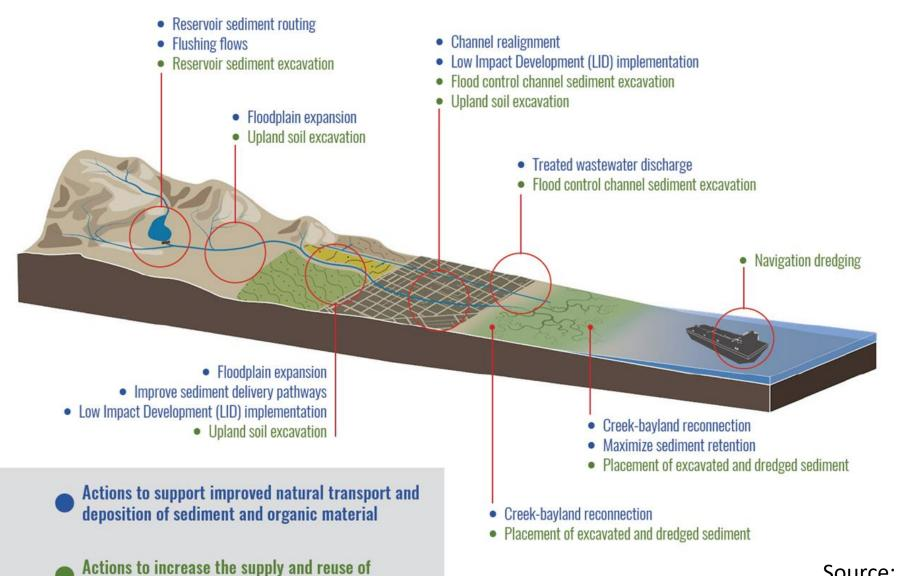
- SFBRA funds matched by state and federal sources
- Permits
  - Bay Restoration Regulatory Integration Team is helping to speed up process
- Sediment
  - Most sites are subsided
  - Not enough sediment to meet the needs of planned restoration projects



SAN FRANCISCO BA








additional sediment resources

Source: Sediment for Survival, San Francisco Estuary Institute, 2021

### What is the SF Bay Restoration Authority?

- The San Francisco Bay Restoration Authority was created by the legislature in 2008 due to the urgent need to restore the Bay.
- It has a Governing Board made up of local elected officials across the region.
- A community-based Advisory Committee helps guide the Authority.
- Measure AA, which the Authority placed on the ballot in June 2016, generates funds to accomplish its mission.
- An Independent Oversight Committee provides an unbiased annual review of the Authority's work.



SAN FRANCISCO BA

#### Measure AA: San Francisco Bay Clean Water, Pollution Prevention and Habitat Restoration Program

- \$12/year parcel tax generates \$500 million over 20 years for restoration around SF Bay.
- Passed with over 70% support in the 9-county Bay Area.
- Complete restoration is estimated to cost over \$2 billion. Measure AA funds will leverage state and federal funds.



AN FRANCISCO BAY





### SF Bay Restoration Authority Act Eligibility

#### The Restoration Authority can fund:

- 1. Habitat projects that will restore, protect, or enhance tidal wetlands, managed ponds, or natural habitats along the shoreline.
- 2. Flood management features that are part of a habitat project.
- 3. Public access or recreational amenities that are part of a habitat project.





**RESTORATION AUTHORITY** 

Photo: National Geographic

9

#### Where is "along the Shoreline"?

- **Subtidal Habitats:** Area lying below mean low tide, within a reasonable distance of the shoreline.
- **Baylands:** Areas that lie between the maximum and minimum elevations of the tides over multiyear cycles, including those areas that would be covered by the tides in the absence of levees or other unnatural structures, including the portion of creeks or rivers located below the head of tide.
- **Transitions Zones:** Uplands adjacent to potential or actual tidal wetlands that can provide transitional habitat and/or marsh migration space, as well as areas that are needed to enhance the project's resilience to projected sea level rise.



### Measure AA Eligibility: 1) Safe, Clean Water and Pollution Prevention



- Improve water quality by reducing pollution and engaging in restoration activities
- Reduce pollution levels through shoreline cleanup and trash removal
- Restore wetlands that provide natural filters and remove pollution
- Restore creeks where they flow into the Bay



## Measure AA Eligibility: 2) Vital Fish, Bird and Wildlife Habitat

- Enhance the SF Bay National Wildlife Refuge, shoreline parks and open space preserves and other public lands for expanded and improved habitat for fish, birds, and mammals
- Protect and restore wetlands and other Bay and shoreline habitats to benefit wildlife including shorebirds, waterfowl, fish
- Provide for stewardship, maintenance and monitoring of habitat restoration projects to ensure ongoing benefits to wildlife and people





## Measure AA Eligibility: 3) Integrated Flood Protection

- Provide nature-based flood protection through wetland and habitat restoration
- Build and improve levees that are a necessary part of wetland restoration activities to protect existing shoreline communities, agriculture and infrastructure





RESTORATION AUTHORITY

### Measure AA Eligibility: 4) Shoreline Public Access

- To provide safer and improved public access, as part of and compatible with wildlife habitat restoration projects in and around the Bay:
- Construct new, repair existing, and/or replace deteriorating public trails, signs and related facilities along the shoreline and manage these facilities
- Provide interpretive materials and special outreach events about pollution prevention, wildlife habitat, public access, and flood protection, to protect the Bay's health and encourage community engagement





**PESTORATION AUTHORITY** 

## Measure AA: Prioritization Criteria for Grant Decisions

- Greatest positive impact
- Greatest long-term impact
- Geographic distribution
- Leverage state and federal dollars
- Benefit economically disadvantaged communities
- Benefit region's economy
- Engage youth and young adults
- Incorporate monitoring, maintenance and stewardship
- Meet selection criteria of State Coastal Conservancy, SF Bay Conservation and Development Commission and SF Bay Joint Venture



#### **Geographic Distribution of Funds**

Region	Counties	Percentage
North Bay	Sonoma, Marin, Napa & Solano	9%
East Bay	Contra Costa & Alameda	18%
West Bay	San Francisco & San Mateo	11%
South Bay	Santa Clara	12%
Baywide	All 9 Counties	50%



**RESTORATION AUTHORITY** 

#### Measure AA

- No more than 5% of the tax proceed may be used for administration. Interest and other income can supplement the 5%.
- Forms the Independent Citizens Oversight Committee





### Oversight Committee: Roles of the Committee

- Annually review the Authority's conformance with Measure AA;
- 2. Review the Authority's audits and expenditure and financial reports; and
- 3. Publish an annual report of its findings, which will be posted on the Authority's website.




SAN FRANCISCO BAY RESTORATION AUTHORITY



#### **SFBRA Annual Report**

**RESTORATION AUTHORITY** 

- Authority Overview
- Chair's message
- Centering Equity
- Adapting to COVID-19
- Project Map
- Regional Updates
- Performance Measures
- Financial Summary

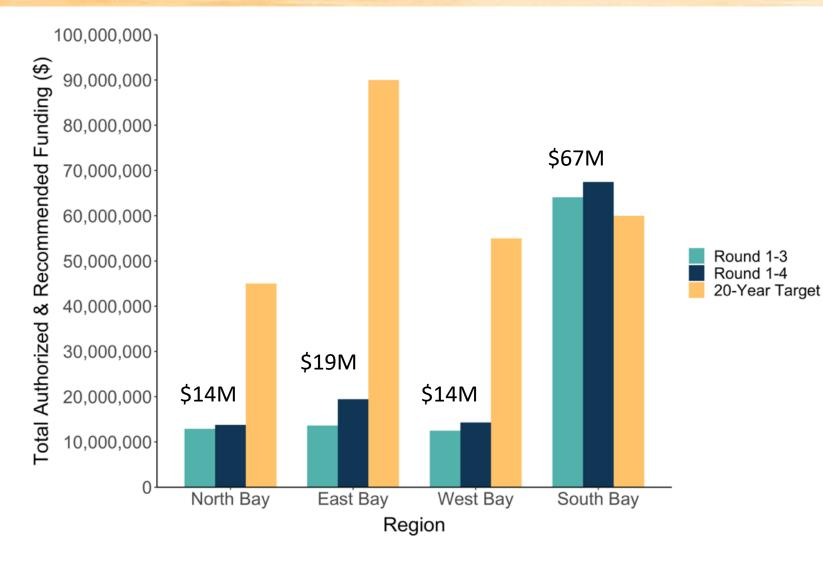


### **Projects Funded to Date**

- 30 Projects Funded to Date
- Includes Two Community Grants
- Projects in Each Region
  - North: 11
  - East: 9
  - West: 5
  - South: 3
  - All Regions: 2 (Invasive Spartina Project and BRRIT)
- Total amount authorized through to date: \$117M



#### **Progress Towards Geographic Distribution Targets**



EXPECTED Percentage of 20-Year Target after 4 out 20 Years: 20%

ACTUAL Percentage of 20-Year Target after 4 out of 20 Years:

- North Bay 31%
- East Bay 22%
- West Bay 26%
- South Bay >100%

#### **Regional Opportunities**

- South Bay: Greatest acreage of tidal marsh restoration underway, i.e., South Bay Salt Ponds Restoration Project and Shoreline Project
- North Bay: Greatest potential for additional tidal marsh restoration acreage through acquisitions and restoration of protected land
- East Bay and West Bay: Greatest opportunities for living shorelines and benefits to economically disadvantaged communities, e.g., parks, trails, jobs, internships





SAN FRANCISCO BAY RESTORATION AUTHORITY



#### LIVING SHORELINES SUPPORT RESILIENT COMMUNITIES

Living shorelines use plants or other natural elements—sometimes in combination with harder shoreline structures—to stabilize estuarine coasts, bays, and tributaries.



**One square** mile of salt marsh stores the carbon equivalent of 76,000 gal of gas annually.







Living shorelines improve water quality, provide increase biodiversity, and promote recreation.



Marshes and oyster reefs act as natural barriers to waves. 15 ft of marsh can absorb 50% of incoming wave energy.



Living shorelines are more resilient against storms than bulkheads.



33% of shorelines in the U.S. will be hardened by 2100, decreasing fisheries habitat and biodiversity.



Hard shoreline structures like **bulkheads** prevent natural marsh migration and may create seaward erosion.

The National Centers for Coastal Ocean Science | coastalscience.noaa.gov Some graphics courtesy of the Integration and Application Network, University of Maryland Center for Environmental Science (ian.umces.edu/symbols/)

## Encinal Dune Restoration and Public Access Project \$450K: CONSTRUCTED

- East Bay Regional Park District
- Implementation Project in City of Alameda
- Project objectives:
  - Remove non-native vegetation.
  - Restore dune habitat.
  - Stabilize eroding shoreline.
  - Remove dilapidated barge and debris.
  - Improve water access.





SAN FRANCISCO BA

### Lower Walnut Creek Restoration Project \$7.9M: LEVEE BREACHED



Contra Costa County Flood Control and Water Conservation District






Restoring wetland habitat by breaching levees to reintroduce the tides to diked former baylands

SAN FRANCISCO BAY

#### Coyote Hills Restoration and Public Access Project \$4M: MOVING FROM PLANNING TO IMPLEMENTATION

- East Bay Regional Park District
- Planning and Implementation Project
- Project objectives:
  - Increase the area and habitat quality of wet meadow, seasonal wetland, willow thicket and mixed riparian forest.
  - Install over 4 miles of trails, wildlife overlooks, parking, restrooms, picnic areas, and interpretive exhibits.






**RESTORATION AUTHORITY** 

## Terminal Four Wharf Removal Project \$2.3M: TO BE IMPLEMENTED SOON

- City of Richmond
- Implementation Project
- Project Objectives
  - Demolish derelict pilings, decking, and two buildings
  - Construct enhanced rock slope protection
- The primary ecological benefits will result from removal of the derelict structures and debris; the innovative living shoreline component of the project will provide additional habitat benefits.





SAN FRANCISCO BA

## Oakland Shoreline Leadership Academy \$180K: NEARING COMPLETION

- West Oakland Environmental Indicators Project
- Community-Led Planning Project
- Project objectives:
  - Educate a cohort of local residents about environmental and social issues along the Oakland shoreline.
  - Develop shoreline restoration projects in Oakland.





SAN FRANCISCO BA

## San Leandro Treatment Wetland Project \$539K: PLANNING NEARING COMPLETION

- City of San Leandro
- Planning Project
  - Grantee has applied for implementation funds.
- Project objectives:
  - Prepare detailed design and permit applications for a multibenefit treatment wetland that will remove nitrogen from treated wastewater.
  - Improve habitat value of a contaminated shoreline site.





### Hayward Marsh Restoration Project \$500K

**RESTORATION AUTHORITY** 

- East Bay Regional Park District
- Planning Project
- Project objectives:
  - Prepare a conceptual design and permit applications for restoration from brackish marsh to salt marsh and seasonal wetlands.
  - Plan for levee improvements and improvement of the Bay Trail which runs atop the levee to the Hayward Shoreline Interpretive Center.



### Long Beach Restoration Design Project \$515K

- City of San Leandro
- Planning Project
- Project objectives:
  - Prepare a conceptual design for restoration of an eroding sand spit that provides habitat and protects the marshes behind it.
  - Plan for restoring public access.





AN FRANCISCO BA

## North Richmond Shoreline Living Levee \$645K

- West County Wastewater District
- Planning Project
- The planning objectives
  - Create transitional upland habitat,
  - Provide flood protection to critical infrastructure and neighboring disadvantaged communities
  - Improve public access to the North Richmond Shoreline in western Contra Costa County.





North Richmond Shoreline from Castro Cove to Point Pinole Regional Park

SAN FRANCISCO BAY

#### 2021-2022 Grant Round

- Application Period: July 8 Oct 7, 2021
  - Pre-application and consultation strongly encouraged
  - Email grants@sfbayrestore.org
- Award Dates: Starting in Spring 2022
- Funding Available: Up to \$12 million
- More Information:

https://www.sfbayrestore.org/restoration-authoritygrants





SAN FRANCISCO BAY

#### 2021-2022 Grant Round: Berkeley-Related Applications

- City of Berkeley: The West Berkeley Aquatic Park Urban Estuarine Habitat Restoration and Community Engagement Project
- East Bay Regional Park District: McLaughlin Eastshore State Park – Berkeley North Basin Project
- San Francisco Estuary Institute: Regionally Advancing Living Shorelines in SF Bay
  - Includes three Berkeley sites





**RESTORATION AUTHORITY** 

#### 2021-2022 Community Grants Program



- Application: April 2021 release
  - Initial and revised applications accepted on rolling basis
  - Email grants@sfbayrestore.org
- Award Dates: rolling basis
- **Funding Available:** up to \$100k per project
- More Information:

https://www.sfbayrestore.org/communitygrants



Two East Bay projects coming soon!

#### **Eligible Projects for Community Grants**

- Community visioning led by community-based organizations in economically disadvantaged communities (EDCs)
- **Training** for EDC leaders to develop, apply for, and implement small shoreline habitat projects
- Supporting community-based organizations in EDCs in gaining knowledge of shoreline issues and building relationships with government agencies and nonprofits
- Implementing shoreline habitat projects with strong community benefits




*PESTOPATION AUTHORITY* 

Photo: Linda Tong



#### Website Resources: sfbayrestore.org

- Governing Board, Advisory Committee, Oversight Committee
- Resources: 1) Publications, 2) Financial Statements, Budgets, Workplans
- Current Projects Page
  - Map of Funded Projects
  - Project Summary and Media
  - Staff Recommendation (linked at the bottom of each project page).







**RESTORATION AUTHORITY** 

# Thank you!

www.sfbayrestore.org

38